West Area Planning Committee Presentation

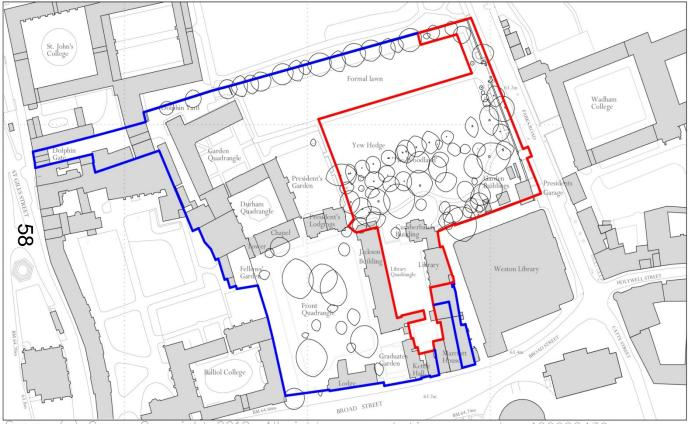
18/01340/FUL

Trinity College – Site photos





Location Plan



Survey (c) Crown Copyright 2018. All rights reserved. Licence number 100022432

Adjacent Properties and Boundaries are shown for illustrative purposes only and have not been surveyed unless otherwise stated.

All areas shown are approximate and should be verified before forming the basis of a decision.

Do not scale other than for Planning Application purposes.

All dimensions must be checked by the contractor before commencing work on site.

No deviation from this drawing will be permitted without the prior written consent of the Architect.

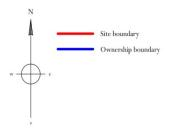
The copyright of this drawing remains with the Architect and may not be reproduced in any form without prior written consent.

Ground Floor Slabs, Foundations, Sub-Structures, etc. All work below ground level is shown provisionally. Inspection of ground condition is essential prior to work commencing.

Reassessment is essential when the ground conditions are apparent, and redesign may be necessary in the light of soil conditions found. The responsibility for establishing the soil and sub-soil conditions rests with the contractor.



Scale 1:1250



Date Description Initials

Trinity College

New Teaching, Residential & Auditorium Building

TITLE: Site Location Plan

SCALE: 1:1250 @A3

DATE: 2018/04

DRAWING No:5446/01

DRAWN BY: AMS



OLD HYDE HOUSE, 75 HYDE STREET WINCHESTER, HAMPSHIRE, SO23 7DW TELEPHONE: 01962 843843 FACSIMILE: 01962 843303 $www, adamarchitecture.com \ contact@adamarchitecture.com\\$

LONDON OFFICE: 6 QUEEN SQUARE, WC1N 3AT TELEPHONE: 020 7841 0140 FACSIMILE: 01962 843303 ADAM ARCHITECTURE IS A TRADING NAME OF ADAM ARCHITECTURE LIMITED


Ariel View of Trinity College and the site



View from Parks Road towards Weston Library



View of site from Parks Road





Wadham College and Kings Arms PH opposite the site on Parks Road



View into Trinity College's formal lawn through the Stuart Gates on Parks Road




View into Trinity College's formal lawn to Garden Quad (listed grade I)



66

Oblique view of Cumberbatch through the gates



The President's Garage, Parks Road




The President's Garage & side access of Weston Library, Parks Road



North elevation of the Weston Library





View towards the Cumberbatch Building across the formal lawn, yews trees to the forefront



View towards the Cumberbatch from across the formal lawn (adjacent to Parks Road)



View towards the Cumberbatch and Weston from across the formal lawn (half way down)



Cumberbatch Building

View of the





Library Quad, Library LHS, Norrington Room below ground



View of the rear of the Cumberbatch Building, Library Quad



The Library and Cumberbatch Building, Library Quad





Inside the Weston Library Conservation workshop



Inside the Weston Library Conservation workshop



 ∞

View out through the Weston Library Conservation workshop windows



View from one of the Conservation workshop windows towards the site





View from Weston Library Reading Room windows towards the site



Inside the Reading Room, Weston Library







View out of one of the Reading Room windows towards the site, Weston Library



View of one of the Reading Room windows, Weston Library





View from Weston Library Reading Room window towards the site and Parks Road



View from Weston Library (stair case) towards the site (President's Garage)



View from Weston Library (stair case) towards the site



View out towards the site across the Weston Library's side access and the gardeners buildings behind the President's Garage.



This page is intentionally left blank